ShuttlePilot

Safety & Efficiency in Offshore operations

ShuttlePilot is a completely customisable berthing aid for the Offshore Oil & Gas industry. It is designed to assist pilots in the process of monitoring the berthing of offload tankers to an FPSO/ FSRU/ FLNG/ SBM.

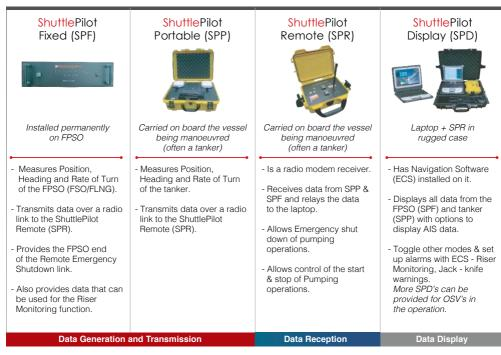
ShuttlePilot gives accurate and real-time information of relative positioning and complete awareness of the dynamics of both vessels during the approach. ShuttlePilot is suited to perform all kinds of Offshore Oil & Gas operations like tandem mooring, side-by-side mooring, ship to buoy mooring and single point mooring.

In addition to its primary navigation function, ShuttlePilot also offers a host of additional options to augment robustness and safety of operations. Functions like Emergency Shutdown (ESD), Riser monitoring, Pumping, Hawser Tension monitoring and a number of customisable warnings & alarms allow the pilot to have better control of the entire process, remotely from the tanker.

With ShuttlePilot, the efficiency and safety of oil and gas operations, can be significantly boosted. Apart from being accurate and reliable, the ShuttlePilot system is also highly preferred due to its portability and familiarity. With real-time & synchronised information about the dynamics of the FPSO, the tanker and other vessels of the operation, pilots have a reference source of critical information.

Navicom Dynamic Innovate | Integrate | Communicate

ShuttlePilot - Components (Hardware)



ShuttlePilot - Concept of Operation



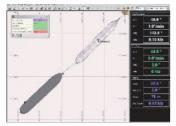
ShuttlePilot - Components (Software)

Using the information from the sensors, their orientation and the dimensions of the vessel, the **software is able to generate and display**:

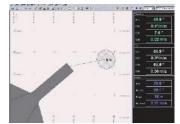
- Absolute position, Heading and Rate of Turn of the FPSO and of the Tanker
- Relative data (distance, speed bearing) between the Tanker bow and FPSO stern (and/or SPM centre)
- COG & SOG for FPSO and Tanker (including approach vectors)
- Graphical prediction at user-selectable intervals of future position of the tanker during approach & berthing
- AIS targets within range (need AIS plug)



ShuttlePilot - Assisting Primary Operations





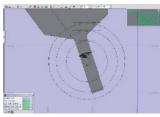


Tandem Mooring

Side-by-side Mooring

Ship to Buoy Mooring

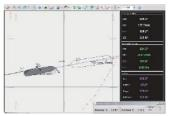
ShuttlePilot - Additional Options



Riser monitoring for integrity of mooring – add-on to main system or stand alone



ESD - for initiating an emergency shut down of pumping Pumping - to stop flow or send signal to start flow



Hawser tension display for safety of operations - add-on to main system or stand alone

*We also provide other engineered solutions as per your unique needs, to support various offshore operations.

ShuttlePilot Features

Improves Safety

- Provides reliable & accurate data to support critical decision making.
- Early warnings can be set for excessive closing speeds and/or yawning of FPSO during approach.
- Optional display on tug can be used to monitor rig alignment.
- Exceptional in poor visibility conditions.

Efficient & Reliable

- Completely independent of either vessels' systems.
- Same high quality data on-board every vessel.
- Provides total situational awareness of the relative position of both (or more) vessels.
- Early indications of developing trends during approach, improves odds of success on first attempt.

Improves Operational Performance

- Improved situational awareness when combined with ` available tools.
- Recordings are invaluable for pilot training & risk management.
- Can incorporate additional data (from shore based systems) in the software and make available alongside other data from the sensors.
- Hot swappable batteries ensure continued performance for longer offtake operations.

Ease-of-use

- Easy to set-up.
- Built and packaged for portability and tough conditions.
- Fully customisable as per unique requirements of the customer & their operations.

ShuttlePilot - Performance Specifications

Position	0.25m (SB 0.08m (Atla 0.01m (RT
Rate Of Turn (ROT)	± 0.5°/min
Heading	± 0.02°
Velocity (SOG)	± 0.04m/se
Pitch/roll	<1°
Heave	5cm
Data Output	GPGGA, G GPVTG & I

0.25m (SBAS/DGPS) 0.08m (Atlas) 0.01m (RTK)

0.04m/sec (0.1kn)

GPGGA, GPHDT, GPROT, AIVDM, GPVTG & battery status



* Detailed specs are available for each component of the system. Please request datasheets for ShuttlePilot Fixed, Portable, Remote and Display.

Entirely customisable Portable Pilot systems, fully packaged & ready-to-use

- Sensors
 - Display (we offer a range of ruggedized laptops & tablets)
 - Software (fully installed & configured)

- ENC's (fully installed)

There are over 20 operations using ShuttlePilot today. Some of them are:

- FSO Liberdade, Conoco Philips, Australia
- FPSO Pyrenees, BHP Billiton, Australia
- FPSO OKHA, Woodside Energy, Australia
- Mundra SPM, HMPL, India
- Mangalore SPM, MRPL, India
- FPSO Peregrino, Statoil, Brazil
- FPSO John Agyekum Kufuor, Konsberg Eni & Yinson, Ghana
- FPSO Sanha LPG, Chevron, Angola

To refer case studies of our products, please visit our website on: www.navicomdynamics.com/case-studies

▶ 2 year product warranties and all-encompassing (optional) support contracts (3 years or 5 years)

Customised on-site training (individual or groups) with certification

World leading quality, sophistication and an excellent customer experience

Other Navicom Dynamics Portable Pilot Units:

HarbourPilot	Exceptional accuracy and fully independent of ship systems. Supports all piloting operations - anywhere.
ChannelPilot	Small, lightweight and cost effective. Ideal for navigating narrow channels and some restricted manoeuvres.
GyroPilot	Adds smoothed heading and ROT to pilot plug data with GPS fall-back.

L

sales@navicomdynamics.com Call: +64 99155330

www.navicomdynamics.com

Office Address: 2 Parkhead Place, Albany, Auckland, NZ 0632. Postal Address: PO Box 302 193, North Harbour, Auckland, NZ 0751.

Follow us on: 💟 讷 🧗